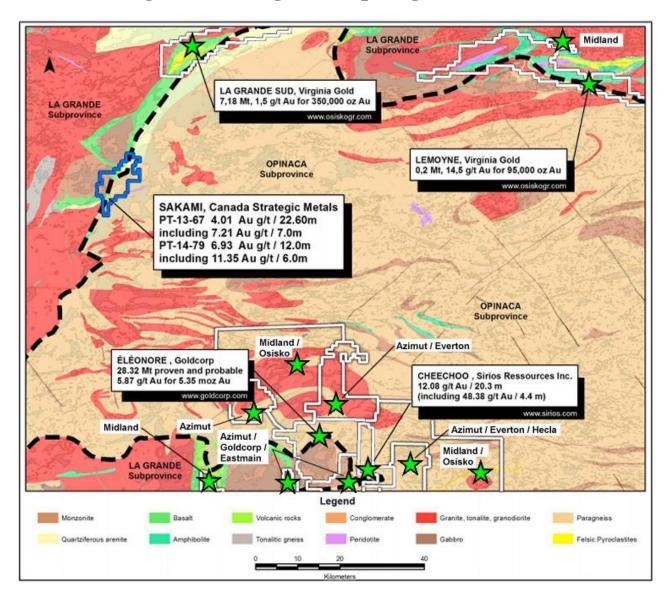
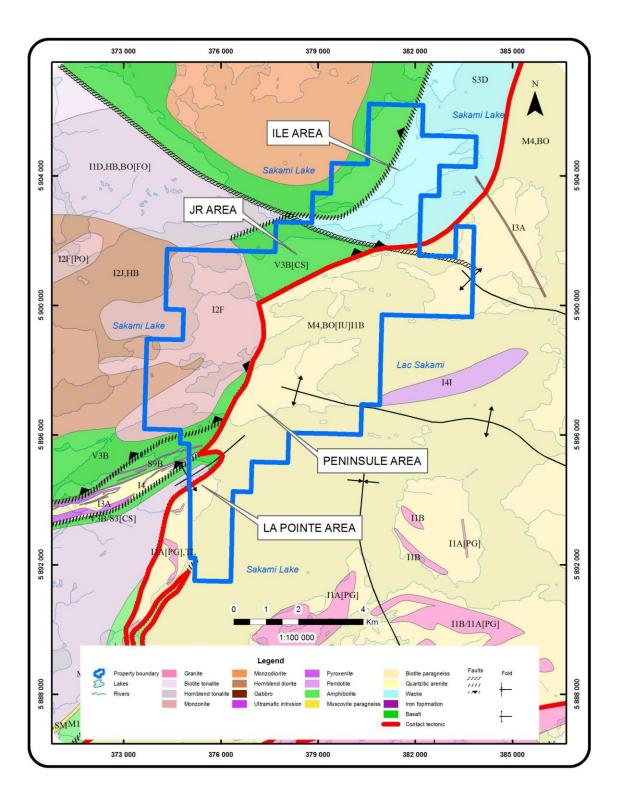
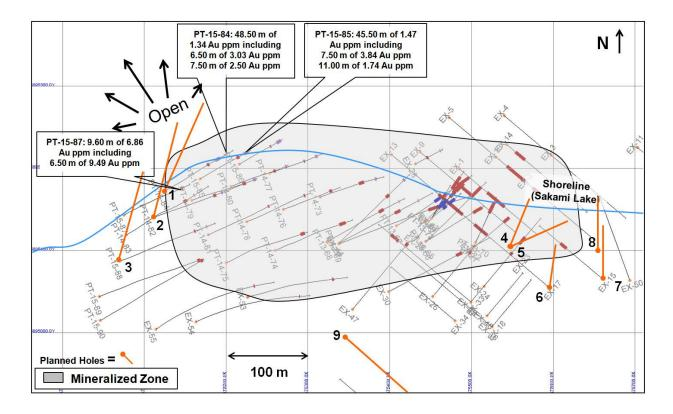
Regional Geological Map (Figure #1)

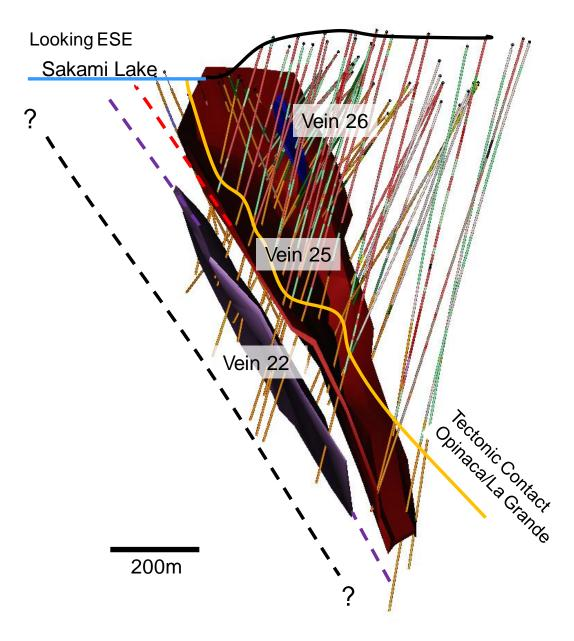


Sakami Property Geology (Figure #2)



La Pointe Zone – Plan View of Vein 25 – Location of Projected Drilling Holes (Figure #3)





La Pointe Zone –Vertical Section (Figure #4)