

Figure 1: Valdecañas Vein West Longitudinal Section

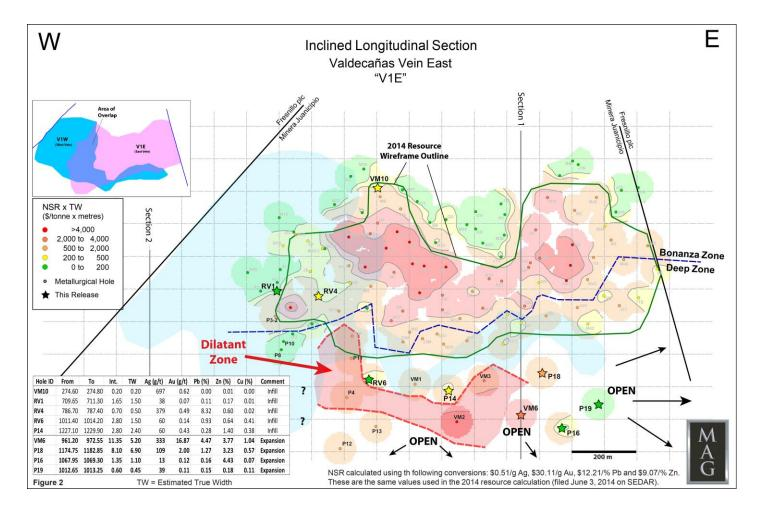


Figure 2: Valdecañas Vein East Longitudinal Section

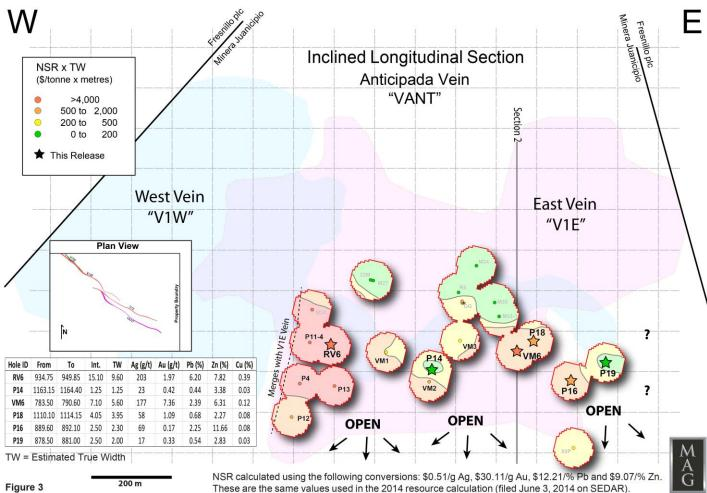


Figure 3: Valdecañas Vein Cross Section through P6

These are the same values used in the 2014 resource calculation (filed June 3, 2014 on SEDAR).

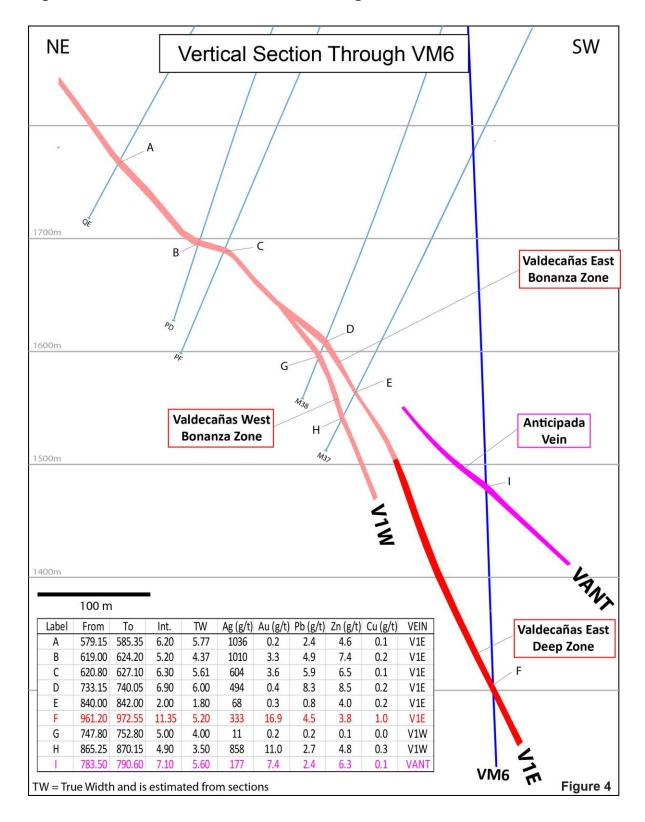


Figure 4: Valdecañas Vein Cross Section through VM2 & M3