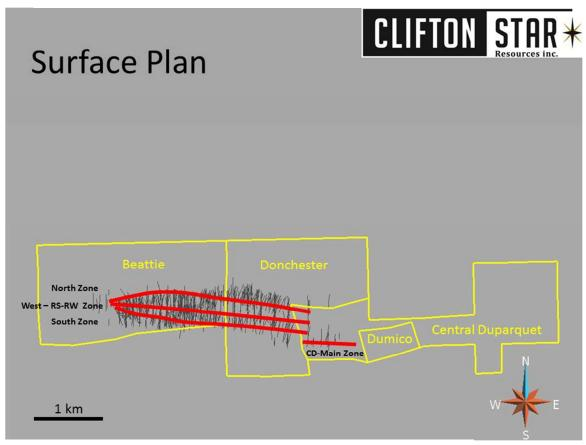
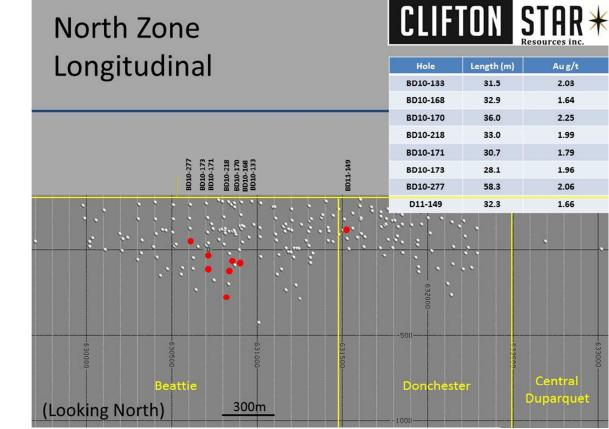
## **SCHEDULE 1**

FIGURE 1

FIGURE 2



LOCATION OF THE MINERALIZATION ON THE DUPARQUET PROJECT

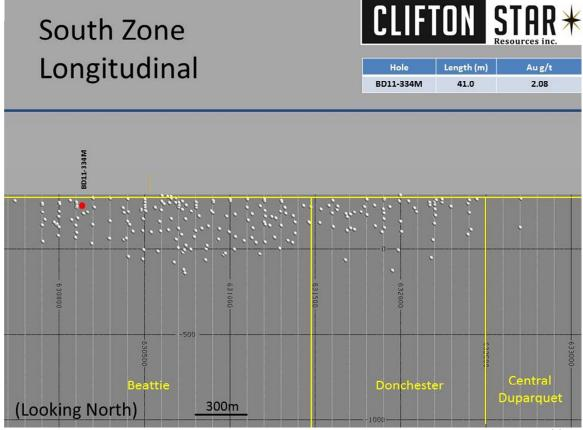


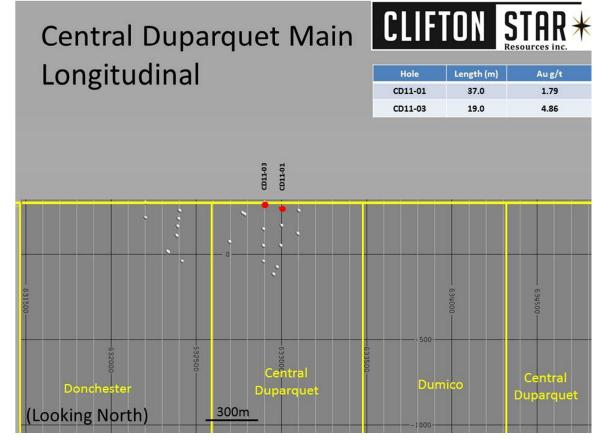
DRILL HOLES LOCATION IN RED

## CLIFTON STAR\* W-RW-RS Longitudinal Au g/t Hole Length (m) BD11-333 78.0 1.69 including 2.55 31.0 BD11-335 9.02 16.0 BD11-336M 19.0 3.76 BD11-339 77.0 2.94 BD11-335 BD11-339 BD11-341 BD11-333 N955-1108 BD11-341 38.0 1.74 Dor :hester (Looking North) 300m

DRILL HOLES LOCATION IN RED

FIGURE 4



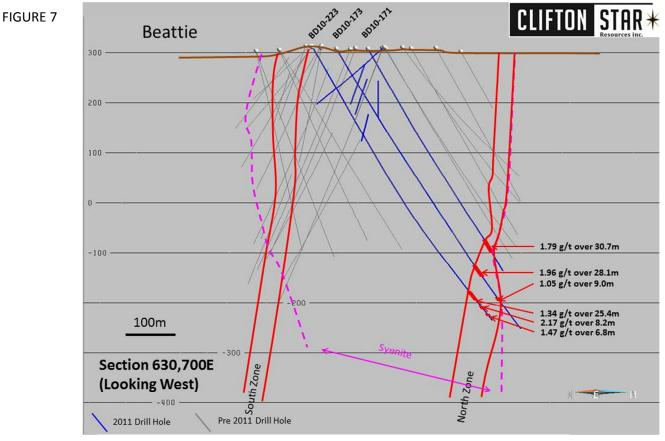


DRILL HOLES LOCATION IN RED

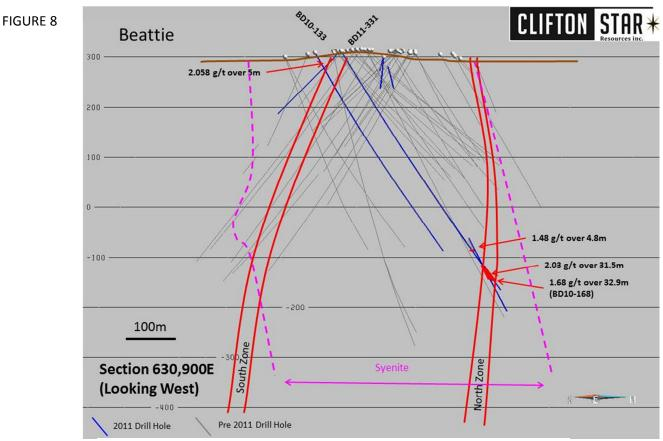
FIGURE 5



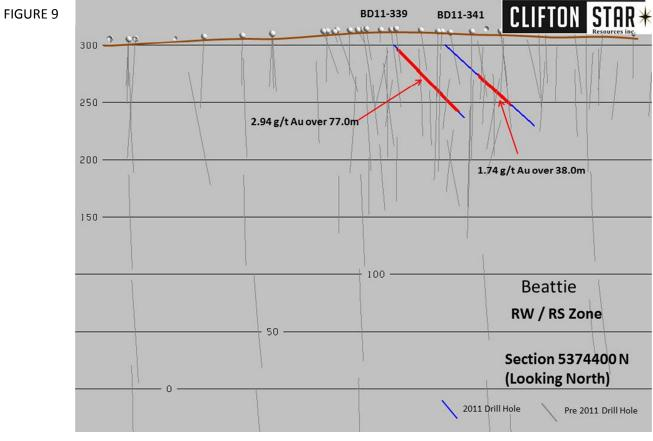
DRILL HOLES LOCATION



DRILL HOLES LOCATION



DRILL HOLES LOCATION



DRILL HOLES LOCATION