

Figure 1: Plan map of the northeast plunging Gryphon mineralized lenses projected up to the simplified basement geology at the sub-Athabasca unconformity.

Inclined Longitudinal Section, Gryphon A Series Lenses



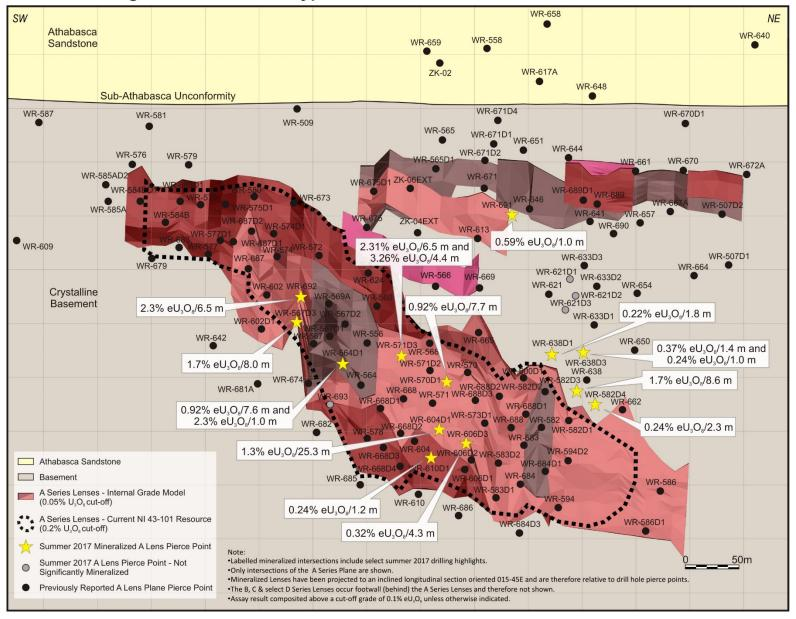


Figure 2: Inclined longitudinal section of the Gryphon A series lenses.

Inclined Longitudinal Section, Gryphon B Series Lenses



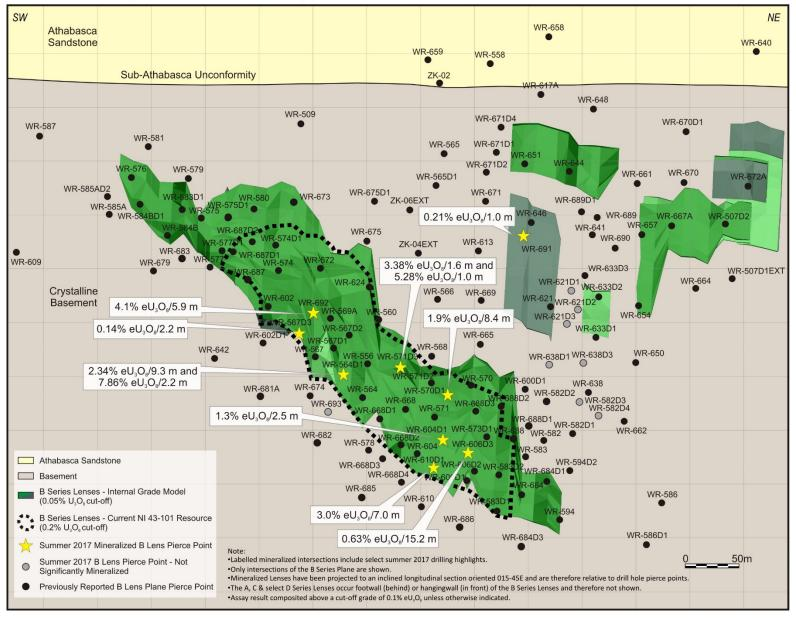


Figure 3: Inclined longitudinal section of the Gryphon B series lenses.

Inclined Longitudinal Section, Gryphon C Series Lenses



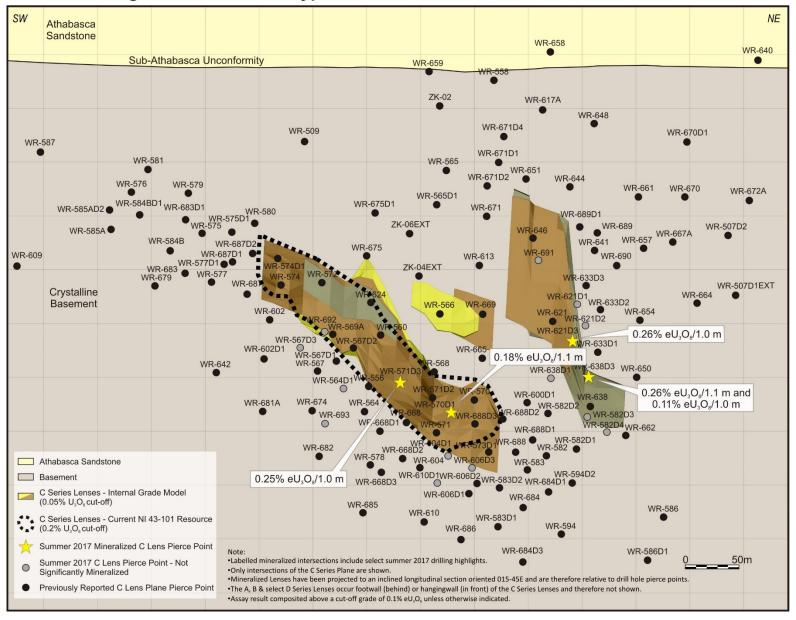


Figure 4: Inclined longitudinal section of the Gryphon C series lenses.

Inclined Longitudinal Section, Gryphon D Series Lenses



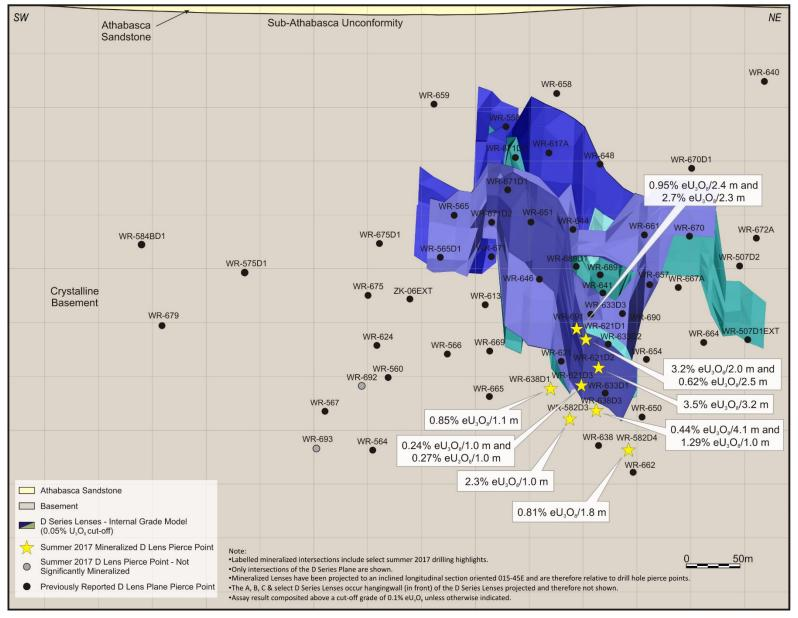


Figure 5: Inclined longitudinal section of the Gryphon D series lenses.