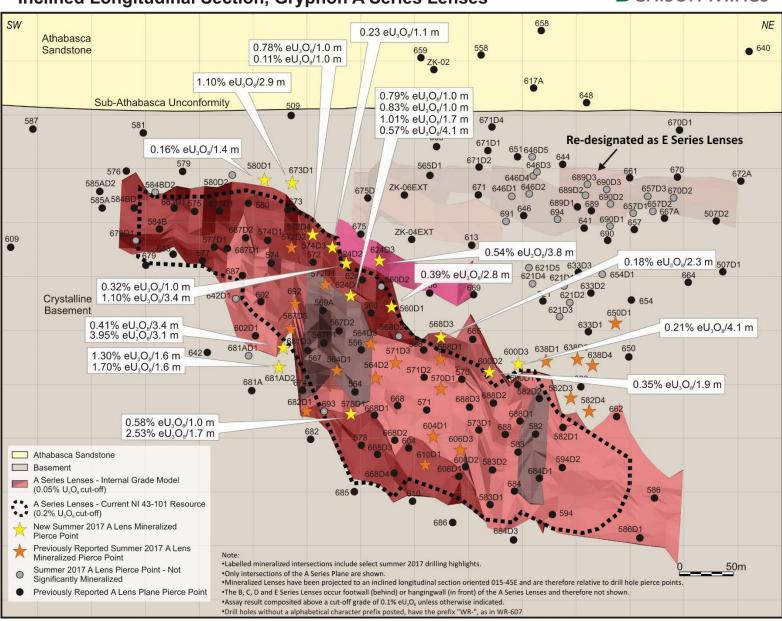


Figure 1: Plan map of the northeast plunging Gryphon mineralized lenses projected up to the simplified basement geology at the sub-Athabasca unconformity.



**Inclined Longitudinal Section, Gryphon A Series Lenses** 

**D**enison Mines

Figure 2: Inclined longitudinal section of the Gryphon A series lenses.

## **Inclined Longitudinal Section, Gryphon B Series Lenses**

**D**enison Mines

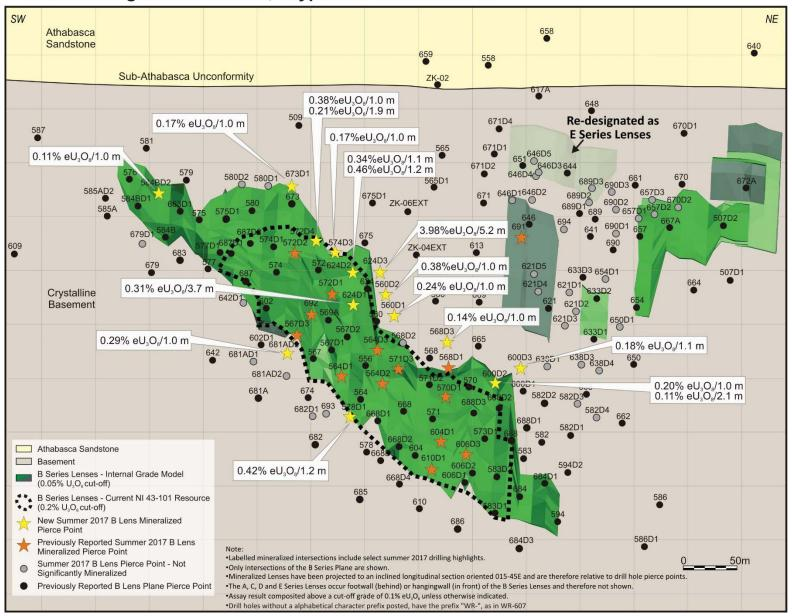


Figure 3: Inclined longitudinal section of the Gryphon B series lenses.

## **Inclined Longitudinal Section, Gryphon C Series Lenses**

**D**enison Mines

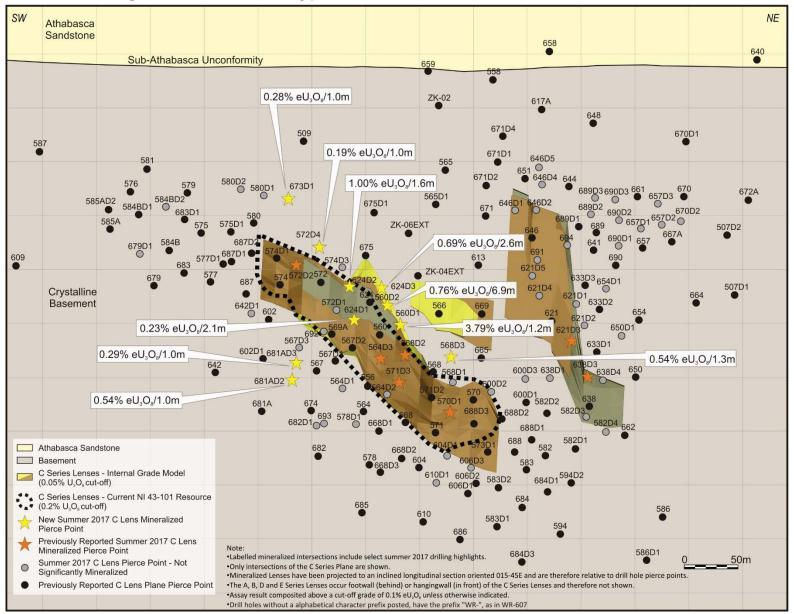
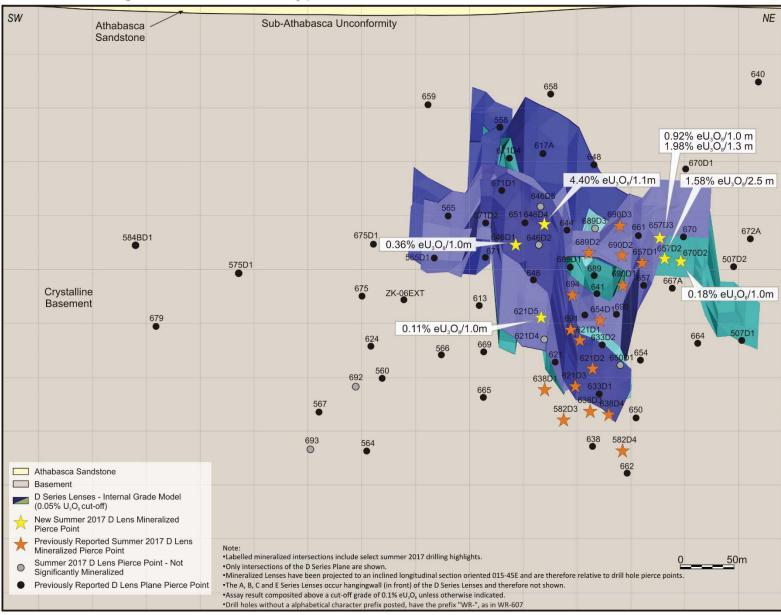


Figure 4: Inclined longitudinal section of the Gryphon C series lenses.



## **Inclined Longitudinal Section, Gryphon D Series Lenses**

**D**enison Mines

Figure 5: Inclined longitudinal section of the Gryphon D series lenses.

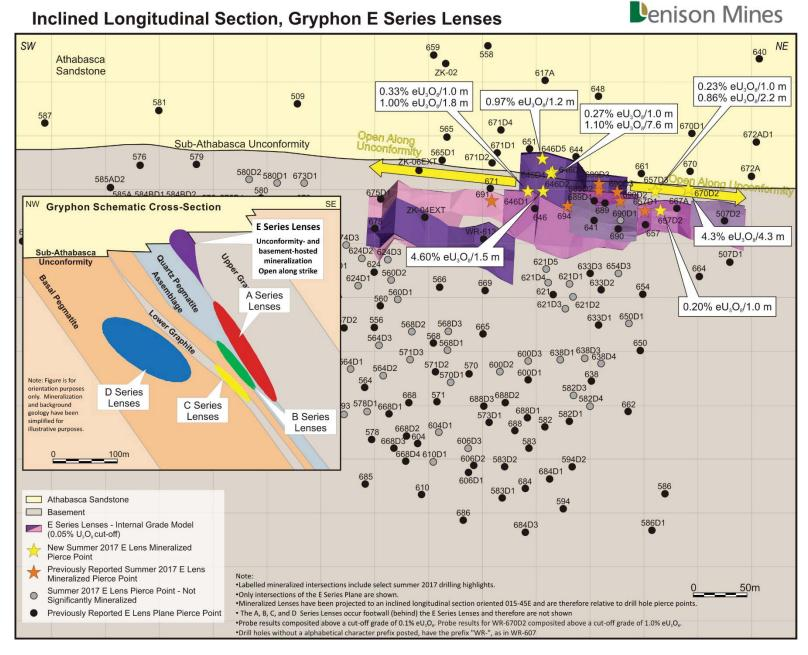


Figure 6: Inclined longitudinal section of the Gryphon E series lenses.

## Plan Map, Gryphon E Series Lenses

**D**enison Mines

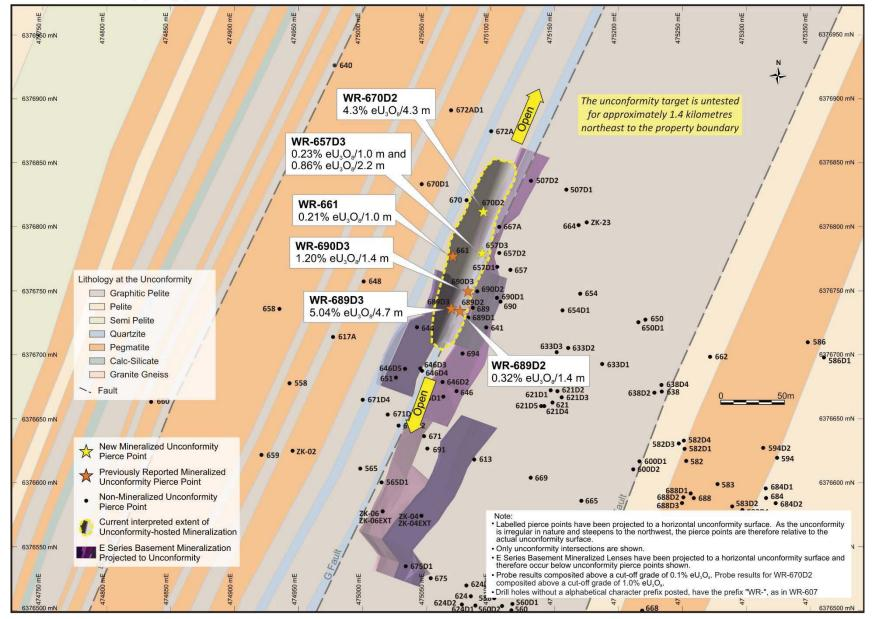


Figure 7: Plan map of the Gryphon E series lenses (unconformity and upper basement mineralization).